BEST PRACTICE BICYCLE INFRASTRUCTURE ELEMENTS

Literature research on best practice elements of bicycle infrastructure

Author Korbinian Kreutzarek

Supervisor Dr.-Ing. David Durán Rodas

Institution Chair of Urban Structure and Transport Planning Technische Universität München Arcisstraße 21, 80333 München

Submitted 29th of May 2022

Declaration of Authorship

I hereby certify that this thesis has been composed by me and is based on my own work, unless stated otherwise. No other person's work has been used without due acknowledgement in this thesis. All references and verbatim extracts have been quoted, and all sources of information, including graphs and data sets, have been specifically acknowledged.

Date: xx th of June, 2022

Signature:

Abstract

Good cycling infrastructure can positively impact the number cyclists and the bicycle mode share as Hull and O'Holleran found out in 2014. This research therefore concludes selected best practice examples in the context of bicycle infrastructure. It highlights and defines infrastructural elements which improve the overall safety or the comfort of the cyclists, as well as enhance the directness and the interconnectivity of a bicycle network. The findings were collected through the method of scientific literature review. For a more convenient structure of the paper, the findings have been grouped in the categories of *Bicycle Paths & Lanes*, *Intersection Design*, *Bicycle Storage* and *Urban Design*. Each item contains a brief description, the preceding issue and location examples of where the corresponding infrastructure has been applied to. The main findings of the research are 1) that there is a wide catalogue of best practice examples for bicycle infrastructure to almost every commonly known issue, 2) that best practice is the key to good bicycle infrastructure and, 3) that Denmark and the Netherlands are the pioneers and benchmark countries when it comes to practically proved bicycle infrastructure. This research forms the foundation of a consecutive master thesis that focuses on the implementation of the aggregated elements in the City of Munich.

Tał	ble of Content	
Tal	ble of Content	4
1.	Introduction	
2.	Methodology	8
3.	Findings	
1	3.1 Bicycle Paths & Lanes	
·	3.1.1 Bicycle Highways	
	3.1.2 Stepped Bicycle Paths	
	3.1.3 Bicycle Streets (Highlighted)	
	3.1.4 Cobblestone Cover	
	3.1.5 Heated Bicycle Paths	
	3.1.6 Buffer Space	
	3.1.7 PV Bicycle Path	
	3.1.8 Bollards	
	3.1.9 Self-Illuminating Bicycle Paths	
	3.1.10 Cycle-Contra Flow	
	3.1.11 Use of color	
	3.1.12 Pictograms	
3	3.2 Intersection Design	
	3.2.1 Dutch Intersections (Separated Intersection)	
	3.2.2 Two-stage opposed turn	
	3.2.3 Advanced Stop Lines (ASL)	
	3.2.4 Roundabouts with Bicycle Priority	
	3.2.5 Free Right Turn	
	3.2.6 Traffic Lights for Cyclists	
	3.2.7 Green Wave3.2.8 Cyclists Only Green	
	3.2.9 Traffic Light Indicator	
	3.2.10 Traffic Light Timer	
	3.2.11 Modal Filter	
-		
3	3.3 Bicycle Storage	
	3.3.1 Bicycle Racks	
	3.3.2 Secure parking & parking lockers3.3.3 Automated Parking	
	3.3.4 Parking Garage	
	3.3.5 Flex Parking	
	3.3.6 Remove Car Parking	
	3.3.7 Cargo Bike Parking	
	3.3.8 Bicycle Storage on PT	
3	3.4 Urban Design	17
	3.4 Orban Design	
	3.4.2 30 km/h Streets and Zones	
	3.4.3 Floating Bus Stops	
	3.4.4 Automated Streetlights (Smart Streetlights)	
	3.4.5 Wayfinding & Traffic Signs	
	3.4.6 Prioritized Maintenance on Main Artilleries	
	3.4.7 Rain-Sensors	
	3.4.8 Tram Track Fillers	
	3.4.9 Bicycle Escalator	
	3.4.10 Digital Trip Time Displays	
	3.4.11 Cyclists Counter	
	3.4.12 Foot & Arm Rests	
	3.4.13 Tilted Bins	
	3.4.14 Tools and Pump	

<i>4</i> .	Discussion	20
Bibl	liography	24
List	of Tables	
List	of Figures	56

1. Introduction

1.1. Why should one cycle

Climate change was once called "the biggest threat to security that modern humans have ever faced" by the British broadcaster David Attenborough (Attenborough, 2021, as cited in United Nations, 2021). While the increasing temperatures are a consequence that should most probably be tackled on a global level by politicians and businesses, there are little steps that can be done by everyone – one of them is to change the personal mean of transport. In 2019, the traffic sector was accountable for a fifth of Germany's total greenhouse gas emissions. 95% of those originate from the road sector (Umweltbundesamt, 2021). A possible, emission-free option is the bicycle. In the context of fighting climate change, cycling does not necessarily intend the recreational cycling rather than the use of the bicycle as a daily mode of transport. Especially in cities, where cycling trips are usually faster than by car, it is a serious alternative to the space consuming and (mostly; electric cars excluded) polluting automobile (Reid, 2018; Walker, 2012).

The United Nations initiated a resolution follows a strategy that increase s everyday cycling shares in cities across the globe (Amaral, 2022). While cycling is probably not going to solve the climate crisis on its own, it can definitely be part of the solution process (Bondam, 2019). Besides that, cycling comes with various advantages other than inner city trip times and its emission free operation. Frequent cyclists benefit from a lower chance of cardiovascular diseases, diabetes and obesity as well as better cognitive functioning and improved mental health (Garrad et al., 2012). Besides that it is an almost free mode of transport and provides the feeling of independency and mobility (Rérat, 2020). Yet, bicycles do not only favor the cyclists themselves but also its surroundings. In addition to lower health risks and therefore lower societal costs, bicycles do not emit pollutants nor noise and take up a fraction of the space of a car (Rérat, 2020).

Despite the list of advantages, it seems that many urban planners, politicians and residents have not fully understood the improvement they could achieve - for the city and its inhabitants (Canzler, 2017). In fact, some might see the bicycle purely as the bogeyman of the car that slows down traffic and only has the purpose of annoying cars drivers. Others might not see the necessity of costly bicycle infrastructure if just a few people cycle. Or in the words of Colville-Andersen: "If, while surveying a river or a harbor, you don't see anyone swimming, does that mean you don't need a bridge? No, of course not." (Colville-Andersen, 2018). So, the question, why bicycles are not on same planning and societal level as cars are, is probably better answered by a psychologist, rather than an urban planner (Monbiot, 2019).

1.2. The effect of good cycling infrastructure

Even though the saying "If you build it, they will come" is a misquote from the 1989 movie Field of Dreams ("If you build it, he will come"), it is an often and diversely used quote. In the multi-disciplinary online database Scopus alone, searching for the quote delivers more than 300 scientific documents. While in the movie it was referring to constructing a baseball field and the arrival of a deceased baseball player, the quote is often used for supplying infrastructure and gaining potential clients (Phil Alden, 1989; Powell, 2021).

Powell expresses the example of the Isle of Weight which became the "Tech Island" and home to large technology companies, simply by providing the required infrastructure in the form of broadband internet to most parts of the island (Powell, 2021). Investing great financial means into a project as in the case of the Isle of Weight does however not necessarily have to go in the right way. Prior and during the Summer Olympics in Rio 2016, large financial means were

allocated to the games by the Brazilian government. Yet, after the Olympics had ended the specifically constructure infrastructure was abandoned in no time. The golf course, worth \$16 Million, was shut down only six months after the Olympic Games (Powell, 2021). It proves the point, that simply lavishing a project with money yet without a plan can go wrong. Nevertheless, some cities are putting great financial effort in cycling infrastructure. The City of Oslo is investing more than \$2 Billion in their cycling strategy to increase the mode share to 16 % by 2025 (Sutton, 2016).

As found out in a 2014 case study, providing good cycling infrastructure can have a large impact on mode choice (Hull & O'Holleran, 2014). According to that study, it is necessary to implement a governmental plan, that prioritizes cyclists, provides the required financial means as well as the legal rights and promotes cycling by more than physical infrastructure.

With this as a foundation, cycling infrastructure can improve cyclability of cities – especially in the fields of safety, comfort, and continuity. The study of Hull and O'Holleran also provides an excerpt of infrastructural elements and requirements for such a shift. Inter alia these are wide cycle paths, high quality lighting and good pavement asphalt. It is therefore essential to provide sufficient infrastructure, not only to increase the attractiveness but also the comfort and the safety of urban cycling.

The aim of this research document is to provide a catalogue of best practice infrastructure for bicycle infrastructure that underlines the findings of Hull and O'Holleran (2014). This research is not an encompassing library of all available infrastructural elements rather than a collection of successful and practically proven components of a bicycle network. Besides those, the research also contains selected individual solutions of cities and regions. By covering the fields of bicycle paths and storage as well intersection and urban design, the research provides a wide view on the topic.

This paper is designed to work as a foundation for city planners and people generally interested in bicycle infrastructure or facing a problem with it. An easy comparison of a local issue to the best practice solution is made possible through a summary of the initial issue prior to the introduction of the relevant infrastructural element. A brief description of the solution gives the reader a first idea of it. Most of the elements have three applicable locations that allow the reader to look up local solutions in greater detail – either through the annotated sources, individual research or by contacting the corresponding city.

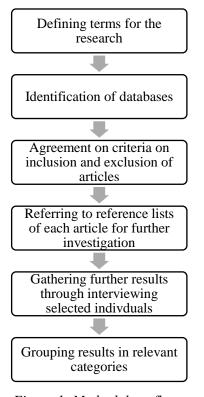


Figure 1: Methodology flow chart

2.2 Interviews

2. Methodology

The literature research about best practice bicycle infrastructural elements was elaborated through the method of a literature review. A comprehensive approach was not chosen due to size of the topic and the aspired extent of the research paper.

The current state of the art of infrastructural and urban design elements were obtained from scientific papers, newspaper articles and online information databases. Additionally, case studies were used to locate the literature findings to corresponding countries, regions, or cities.

The literature review followed the four steps defined by Fink in 2020: Planning, Selection, Extraction, Execution (Fink, 2020). The outcome – the developed methodology steps for this research - is illustrated on the left (Figure 1). Because infrastructural elements in cycling are an encompassing topic, all types of publications were considered during the research. Most resources were journals and newspaper articles, selected books, and open publications from relevant companies as well as publicly available statistical data (e.g., Statista). For the purpose of this research topic company websites and blogs were also considered as a trusty-worthy source if they are published by officially recognized entities and the provided content was available at a second source as well.

To improve the findings gathered through the literature research informal interviews have been conducted. The interviewees were selected representatives of the City of Munich and the Green City e.V. All three interviews were held as an informal discussion meaning they did not follow a preformulated questionnaire nor a were they recorded. The overall aim of the interviews was to get insights on frequently mentioned, unknown or recent infrastructural elements. The interviews were held during the literature review process and did not create new mention worthy results and will further not be mentioned in the findings. Yet, while the interviews did not provide further findings, it supported the comprehensive view on the topic.

2.3 Selection Criteria

To keep this research document to a sensible extent the number of featured elements was limited to a total of 50 solutions during the beginning of the literature research. This number contained both physical elements as well as planning methods and approaches. The capacity limit of 50 elements was chosen in reconciliation with literature like this research paper.

After the literature reviewing process, it was decided by the author to exclude planning principles to focus the paper more on the topic of physical bicycle infrastructure. Therefore, this research document contains 45 entries. Overall, elements were only chosen if they were mentioned in at least two different sources to remain a scientific claim. Yet, most of the sources were found in more than two sources. The selection of elements aimed to highlight solutions that frequently used, nationally or globally, as well as elements that are unique to certain locations. The idea of best practice was interpreted in such a way that a best practice element can be the most practically proven solution to a unique problem as well. As can be seen in the

findings section, the elements were grouped in the four categories of paths and lanes, intersection design, bicycle storage and urban design. During the selection process it was aimed to contain the same number of solutions per category. As can be seen in the subsequent section, the category of bicycle storage contains eight and urban design 14 elements. It must be mentioned, that is not due to differences in the extensiveness of literature findings rather than the overall selection process. Afterall, the selection of elements was rather difficult because the elements lack subjective scientific criteria other than citations in research documents.

3. Findings

The literature reviewing process created various results which are summarized in the following section. Each selected element has a description that either explains its advantage and/or its functionality, a brief analysis of the initial issue and location examples where the corresponding solution has been applied. As described in the previous section, the selected elements were grouped in the categories of Paths & Lanes, Intersection Design, Bicycle Storage and Urban Design. Not only does this improve the overall structure of the research document and makes it more comprehensible but also allows a more systematic coverage of the field of bicycle infrastructure.

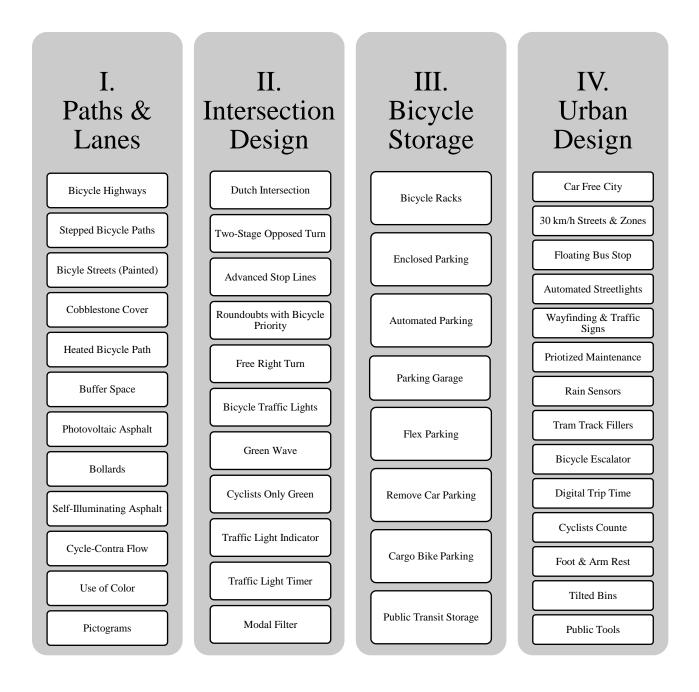


Figure 2: Overview of the best practice elements per category

3.1 Bicycle Paths & Lanes

In the following bicycle paths (separated bicycle lanes) and lanes (on-street bicycle lanes) can be understood as the connecting piece between intersections, bicycle parking and storage and all other types of destinations for cyclists. In this section all elements that are related to bicycle paths and lanes are listed and further explained. Throughout the research various design standards for bicycle paths and lanes have been identified. These range from no designated cycling infrastructure at all to separated, 4-meter-wide one-way paths in the Netherlands (Schröter et al., 2021). Design standards for bicycle paths differ not only from country to country but also from national regions and cities (Schröter et al., 2021). The comparison of design standards is not part of this research document rather than the accentuation of best practice examples. An overview on European standards has been put together by Schröter et al. (2021). More extensive descriptions about each infrastructural element as well as a larger image can be found in the appendix.

Table 1: Overview of Bicycle Pat	th & Lane elements
----------------------------------	--------------------

Infrastructural Element	Description	Initial Issue	Example	
Highway	Long distance, continuous and wide bicycle paths that connect cities and urban regions	Conflict between cyclists and embarking/disembarking passengers	Leuven- Brussels, Mulheim an der Ruhr- Essen, Arnhem- Nijmegen	
Stepped Bicycle Path	Bicycle paths that are physically elevated from streets	Insufficient physical separation between motorized road users and cyclists	Copenhagen, Utrecht, Stockholm	
Bike Street	Streets in which bicycles are prioritized and have additional rights	Insufficient space for bicycle infrastructure	Utrecht, Amersfoort, Bremen	

Cobblestone Cover	Coverup of cobblestone streets/street sections	Unsafe road surface	Seville, Copenhagen	
Heated Bicycle Path	Bicycle paths that are heated from below	Elaborate winter service	Krommenie, Wageningen	
Buffer Space	Safety space between parking lots and bicycle lanes and paths	Risk of dooring (cyclists colliding with opening car doors)	Cleveland, Berlin	
Photovoltaic Bicycle Path	Photovoltaic modules that embedded in bicycle paths	Environmental interference for PV plants	Maartensdijk	
Bollards	Physical barrier (e.g., concrete or plastic) between bicycle paths and streets	Insufficient physical separation between motorized road users and cyclists	Stockholm, Seville, Nantes	
Self- Illuminating Bicycle Path	Fluorescent elements embedded in bicycle paths making the asphalt glow in the dark	Easy to overlook bicycle infrastructure	Lidzbark Warminski, Eindhoven	
Cycle Contra Flow	Cyclists own the right to ride against the direction of one-way roads	Reduced interconnectivity through one-way roads	Munich, Utrecht, Oslo	

Use of color	Use of paint or colored asphalt to mark entire bicycle paths or sections	No in color separation between streets and bicycle lanes/paths	Netherlands, Berlin, New York	Providence in the second secon
Pictograms	Use of symbols to mark bicycle infrastructure or directions	Misuse of bicycle infrastructure by pedestrians and motorized road users	Copenhagen, Berlin, Utrecht	

3.2 Intersection Design

As mentioned in the introduction section, creating a cycling network is the key for improving the cyclability of a city. Intersections play a cruel role in a cycling network. Their main purpose is to efficiently coordinate the crossing of streets and bicycle paths. The design of crossings crucial because intersections are the main site for incidents with bicycles participating (Statistische Ämter des Bundes und der Länder, 2022). Therefore, it is key to not only design intersections to their maximum efficiency but also to increase their safety levels. This section contains all infrastructural elements that support the purpose of good intersection design. More extensive descriptions about each infrastructural element as well as a larger image can be found in the appendix.

Table 2: Overview of Intersection Design elements

Infrastructural Element	Description	Initial Issue	Example	Image
Dutch Intersections	Bicycle paths are distanced from the street in the intersection area	Conflict between turning motorized road users and continuing cyclists	Utrecht, Antwerp	
Two-stage opposed turn	Cyclists turn left in two stages. They cross the intersecting street, turn their bicycle by 90° and go ahead on the subsequent green phase of the intersecting street	Potential risk by turning left in busy intersections	Berlin, Stockholm, Munich	

Advanced Stop Lines	Cyclists move ahead of waiting motorized road users to make themselves more visible	Motorized road users that oversee cyclists at intersections	Utrecht, Berlin, Copenhagen	
Roundabout with Bicycle Priority	Roundabout in which the street and bicycle paths are separated, and bicycles have right of way at the exits	Cyclists and motorized road users having to mix in roundabouts	Copenhagen, Utrecht, The Hague	
Free Right Turn	Cyclists can turn right on intersections regardless of traffic lights	Redundant waiting times at intersections	Brussels, Copenhagen, Paris	Heinekes
Bicycle Traffic Lights	Traffic lights that are designed to meet the requirements of cyclists (height, position, etc.)	Traffic lights solely designed for motorized road users and inflexible intersection coordination	Amsterdam, Berlin, Cambridge	
Green Wave	Traffic lights on main artilleries are coordinated to speed of cyclists change in time to enable a green traffic light wave	Uncoordinated traffic lights prolonging bicycle trips	Copenhagen, San Francisco, Amsterdam	n.a.
Cyclists Only Green	Traffic lights for cyclists turn green earlier and/or longer than the lights for other road users	Missing intersection priority for cyclists	Cambridge, Assen, Copenhagen	Real Providence
Traffic Light Indicator	Small LEDs on the pavement indicate if cyclists can make an upcoming green light in time	Inability to adjust cycling speed to traffic light cycles	Odense, Rotterdam, Copenhagen	

Traffic Light Timer	A timer installed next to the traffic light counts down the seconds of a green or red-light phase	Temptation of running red lights	Frederiksberg, Copenhagen, Amsterdam	
Modal Filter	Cyclists can pass through modal filters while cars or trucks can't. Can be used to stop through traffic in a bicycle street	Lack of separation and traffic flow control possibilities for bicycles and motorized road users	Houten, Stockholm, Cambridge	est and the second seco

3.3 Bicycle Storage

Bicycle storage and bicycle parking is an often neglected, overseen or ignored topic of city planners and architects (Colville-Andersen, 2018). Yet, it is of great importance and can crucially impact the attractiveness of a destination ridden to by bicycle. With various solutions for bicycle parking racks, this section concentrates on the concept of bicycles storage on a larger scale. More extensive descriptions about each infrastructural element as well as a larger image can be found in the appendix.

Table 3: Overview of Bicycle Storage elements

Infrastructural Element	Description	Initial Issue	Example	Images
Bicycle Friendly Parking Racks	Parking racks that enable a safe stand while making locking the bicycle secure and simple	Bicycle racks are often poorly designed and do not offer a safe stand	Helsinki, Munich, Copenhagen	
Parking Lockers	Enclosed compounds or boxes that can only be accessed with a key, pin code, access card etc.	Regular parking racks are not inviting to park expensive bicycles there	Oberhausen- Sterkrade, Hamburg, London	
Automated Parking	Parking towers aboveground or underground that automatically store bicycles in them	Bicycle parking is space intensive	Tokyo, Halle/Saale, Třinec	

Parking Garage	Large scale bicycle parking comparable to car parking garages. Often with secure access and other services	Public transit stations are required to provide large parking supplies	Utrecht, Houten, Münster	
Flex Parking	Parking space is used in dependency of time by cars, bicycles or no one	Urban space is spatially limited and temporally different in demand	Amsterdam, Copenhagen	ССРОСТИТИТИТИТИТИТИТИТИТИТИТИТИТИТИТИТИТИТИ
Remove Car Parking	Car parking is removed to provide more space to cyclists or pedestrians	Car parking require large urban spaces	Oslo, Paris, Barcelona	BEFORE AFTER
Cargo-Bike Parking	Bicycle parking that meets the requirements of cargo bikes	Bicycle parking is often not designed to serve cargo bicycles	Malmo, Dublin, Strasbourg	
Bicycle Storage on Public Transit	Storing facilities that enable simple and sufficient storing possibilities on public transit	Transporting bicycles on public transit is often difficult	NS International, Swiss Railway, Belgium Railway	

3.4 Urban Design

Urban design is a broad field and can contain basically everything that is related to urban public space. In the context of this research paper, it includes all infrastructural elements that can either not be grouped in bicycle paths and lanes, intersection design and bicycle storage, or can be classified as bicycle furniture and legal redesign of street purposes. More extensive descriptions about each infrastructural element as well as a larger image can be found in the appendix.

Infrastructural Element	Description	Initial Issue	Example	Image
Car-Free Cities	Cars are (partly) banned from cities, providing more space for cyclists and pedestrians	Cars take up large amounts of urban space either through roads or parking facilities	Bogota, Oslo, Ghent	
30 km/h Streets	30 km/h streets are shared by cyclists and motorized road users	Speeds above 30 km/h are particularly harmful to cyclists and pedestrians	Paris, Brussels, Madrid	ZONE 30 CIRCULATION APAISÉE ECENTRE
Floating Bus Stops	Bicycle paths are passed behind the bus stop, so cyclists do not have to stop for passengers that embar and disembark the bus. Passengers can wait for transit on an "island" between bicycle path and street	Conflict between embarking and disembarking passengers and cyclists	Berlin, Stockholm, Houten	
Automated Streetlights	When cyclists pass a street or intersection surrounding streetlights are turned on automatically	Streetlights are essential yet require energy and cause light pollution	Port of Moerdijk, Gera, Mechelen	n.a.
Wayfinding & Traffic Signs	Coherent and easy to follow wayfinding shows the directions and lengths to selected destinations. Signs are designed to meet requirements of cyclists	Insufficient wayfinding can make bicycle trips more complicated than necessary	Utrecht, Stockholm, Amsterdam	Astricut Bazz Bazz Bazz Wugts Wugts Constant Constant

Table 4: Overview of Urban Design elements

Prioritized Maintenance	Bicycle infrastructure is prioritized for maintenance	Cycling commuters must often subordinate to car commuters e.g., for winter service	Copenhagen, Oulu, The Hague	
Rain-Sensors	Weather sensors detect rain and enable green waves on main artilleries to speed up travel times of cyclists	Cyclists are particularly exposed to weather	Rotterdam, Groningen, Odense	
Tram Track Fillers	Spring-loaded mechanism or foam is inserted in tram tracks so cyclists cannot catch their wheel in the tracks	Tram tracks are a potential risk to cyclists	Not available	n.a.
Bicycle Escalator	Located at steep hills, bicycle escalators help cyclists to overcome the hill	Steep hills are a physical barrier to certain cyclists	Trondheim	
Digital Trip Time Display	Displays show current travel times to certain locations for cyclists. They can also be used for announcing detours or other information	Communication of notifications on a short notice is not possible	Copenhagen	Rejsetid til Kongens Nytorv 5 min. 20 min. 9 min. 20 min. Pas på hinanden
Cyclist Counter	Cyclist counter help officials to analyze traffic flow. They can also work on a motivational level for cyclist	Gathering data is essential to analyze traffic and demand flows	Munich, Oslo, Copenhagen	
Foot & Arm Rests	Cyclists do not have to step off their bicycle at intersections and thereby keep a bit of their momentum	Stopping and stepping off at intersections makes cyclists lose their momentum	Copenhagen, Montreal, Berlin	

BEST PRACTICE BICYCLE INFRASTRUCTURE ELEMENTS

Tilted Bins	Bins are tilted so garbage can be disposed more easily while cycling	Cyclists must slow down or stop to throw away their garbage	Copenhagen	
Tools & Pumps	Tools and pumps are provided for free so cyclists can do little maintenance work themselves	Cyclists either need tools to do their own repairs or must head to bicycle shops	Munich, Dublin, Utrecht	

4. Discussion

As the purpose of this paper is to identify and to assess the best practice examples of bicycle infrastructure, the findings section featured and assessed various solutions including their initial issue and cities or countries of application. The findings led to the following three key statements.

1. There is a wide catalogue of best practice examples for bicycle infrastructure to almost every commonly known issue.

This research document highlights 45 different best practice examples for the general topics of bicycle paths and lanes, intersection design, bicycle storage and urban design. More than 50 cities are listed in the findings section and almost every infrastructural element has three applicable examples named. As mentioned in the methodology section, the list of infrastructural elements had to be limited to keep this research paper to an appropriate length. It shows that there are certainly various other solutions across the globe, that aim to improve cycling and its infrastructure. While not all of them fall under the concept of best practice, some do. Yet it also shows that there are various issues and problems that need solving. While wide bicycle paths and bollards are long known solution to unprotected and small bicycle paths, rain sensors and smart lighting are solutions to problems that could have not been dealt with, without the required technology.

These technical features though, display the minority of best practice solutions. Most of them concentrate on physical features such as asphalt colors or metal posts to stop through traffic. They have been around for quite a while and symbolize the core of the best practice catalogue. Technical inventions such as the LED strips ahead of traffic lights are an extra that improves the comfort of cyclists but do not necessarily impact the overall safety of cyclists or interconnectivity of a network. Yet, with those new inventions the catalogue gets extended slowly and problems that were not able be dealt with in the past, will be in the future.

The great number of solutions shows that to almost every known issue someone has somewhere already identified a workaround to overcome the problem. As many cities use the same concept or approach to overcome the same issue, the selected idea can be seen as a working and practically proved solution.

Countries like the Netherlands, which have great cycling history, gathered their best practice elements and created their own national design standard – the CROW Design Manual for Bicycle Traffic (Cathcart-Keays, 2016; de Groot & CROW kenniscentrum voor verkeer, 2016). The Dutch bicycle infrastructure is seen as the benchmark blueprint for other countries as the Bruntlett and Bruntlett prove by their book Building the Cycling City: The Dutch Blueprint for Urban Vitality from 2018. The literature investigates to which extent those Dutch blueprints and templates can be and have been transferred to North American cities (Bruntlett & Bruntlett, 2018).

That once again proves the point of the importance yet also the easement that can be achieved with best practice infrastructure. There are solutions to almost every issue, so the need to reinvent the wheel is redundant. It does however not necessarily mean, to stop thinking. Cities, cyclists, bicycles, and technologies change. Cargo bicycles demand other parking facilities than regular bicycles. The internet offers new possibilities for the interconnectivity of infrastructure. But the core solutions for a bicycle network are already there. The bicycle and its operating principle have been the same for decades, yet bicycles got lighter, faster, or more practical.

2. Best practice solutions are the key to good bicycle infrastructure

Through the work of cities like Utrecht or Copenhagen, the need for iterative planning processes and reinventions of the wheel were made almost redundant for other cities. The concept of best practice comes with the great advantages that the thinking, planning, and designing processes do not have to be gone through again. An established solution can be copied from one city and pasted to another one.

Cities like Ljubljana made use of this concept more than 50 years ago. Slovenian architect Edvard Ravnikar initiated the process by writing an article about the bicycle infrastructure in Copenhagen, after which a team of urban planners from Slovenia travelled to the Danish capital. They analyzed the cities infrastructure and took a copy of it to Ljubljana. They implemented 40 kilometers of bicycle tracks, which led to a bicycle mode share rise from two percent to ten percent in one year. After that, mode shares stagnated for four decades, as the city stopped the implementation process of further cycling infrastructure (Colville-Andersen, 2018).

The City of Almetyevsk, located in the southwest of Russia, followed a similar strategy in 2015. They decided to implement 200 kilometers of bicycle tracks across the city based on the model of Dutch bicycle infrastructure with the help of Dutch urban planners. In the first year after the resolution, approximately 50 kilometers worth of cycling paths have been built. Though, due to the challenging climate conditions, different types of asphalt had to be tested in advance and because of the lack of suppliers, own signs were produced. Other than that, the Dutch example has been followed through (Colville-Andersen, 2018).

With success stories like the ones from Ljubljana or Almetyevsk, the functionality of best practice models can be proven. While the example of asphalt adaption in Russia shows that a solution cannot always be transferred from A to B directly, the findings offer a solid framework which can be adapted to local conditions.

Authors like Colville-Andersen, who was part of the design team in the Almetyevsk project, gathered planning concepts and design principles, while the CROW Design Manual for Bicycle Traffic Design or the London Cycling Design Standards describe requirements and dimensions of bicycle infrastructure in detail (Colville-Andersen, 2018; de Groot & CROW kenniscentrum voor verkeer, 2016; Transport for London, 2014).

The literature findings in this paper underline the fact, that best practice is a practically applicable concept for bicycle infrastructure. Originating from the same issue, different cities applied the same solution. Most probably time-delayed and based on the fact, that one city stepped ahead and implemented the respective solution successfully.

Bicycle streets, "Sheffield Stands' and bicycle traffic lights are just a few examples from the findings that must have been initiated by one city and then made their way all over the world.

3. Denmark and the Netherlands are the pioneers and benchmark countries when it comes to practically proved bicycle infrastructure.

Denmark and the Netherlands are often quoted to be the best cycling countries in the world (Cathcart-Keays, 2016). Further, since 2013 the Cities of Utrecht, Amsterdam and Copenhagen were the highest rated cities in the Copenhagenize Index (Copenhagenize Design, 2019a). These statements are underlined by the findings of this research document. Most of the infrastructural elements are found in a Dutch or Danish city. In fact, more than 15 cities listed in the findings section are in the Netherlands or Denmark. Ljubljana and Almetyevsk are just two cities that made use of the existing infrastructure that is available in Copenhagen.

And in fact, the Dutch and Danish cyclists of today benefit from smart decision making in the past. "What started in the 1970s with the oil crises and accelerated through the 1980s and 1990s in Denmark, the Netherlands, and scattered individual cities was a steady, pragmatic process" as described by Colville-Andersen (2018).

While almost five decades of cycling infrastructure planning offer plenty of time for iterative try and error, Colville-Andersen also stresses the fact, that both Denmark and the Netherlands were simply not in a hurry (Colville-Andersen, 2018).

Today both are among a very limited number of countries that have their very own national cycling embassy. Those provide a public-private platform, which aim it is to further improve cycling (Bundesministerium für Digitales und Verkehr, 2022). The ADFC, the General German Bicycle Club, also frequently mentions how Germany could benefit from the solutions provided by the Netherlands and Denmark (ADFC, 2019).

While this research paper concentrates on the bicycle infrastructure rather than planning processes, marketing, or political will power, it quickly becomes clear that cities like Utrecht, Copenhagen and Amsterdam are doing it right – in many ways. But they are not only doing it but did it right. They have already found out, what makes good practical infrastructure and have together created an unwritten catalogue of best practice solutions. Those solutions are not only functionable in Dutch and Danish cities, but also work or can be adapted to work in other places of the world as well. That leaves one concluding finding: Someone who wants to design and provide good cycling infrastructure should in the first-place look, what others did – preferably the Dutch and the Danish – and cannot be too proud to copy something from someone else.

5. Conclusion

The infrastructure catalogue of best practice elements offers a solution to almost every issue. With that in mind it is astonishing that cities still try figuring out how to overcome a certain problem. Cities like Munich implemented a bicycle lane in the middle of a busy street, with cars passing left and right of the cyclists in 2021. While that was only due to a construction site, the lane had to be used for almost a year (Krattiger, 2022). Colville-Andersen commented on a similar issue in Washington: "Why, then, do we see crap like this showing up on city streets? Who, in their right mind, would actually choose to put cycling citizens in the middle of a street with speeding cars on either side? Certainly not anyone with an understanding of the bicycle's role in urban life as transport, or with a sincere desire to encourage cycling and keep people safe." (Colville-Andersen, 2018).

While this subjective comment might not be ideal to scientifically describe the approach of the city planners of Munich for their solution, it shows, that there is a clear misunderstanding of what is a good and a bad solution. Colville-Andersen further states, that a mid-lane bicycle lane can be found in other cities as well, yet it can't be found in cities of the cycling nations Netherlands or Denmark (2018).

Another example for (not) using best practice infrastructure are bicycle stands. The "Sheffield Stand" has proved itself one of the best parking solutions for bicycles, yet there are still cities and companies that use simple parking stands in which the front wheel is pushed in between two metal frames that offer little to no support (Allgemeiner Deutscher Automobil Club, 2018). Coming back to the City of Munich, they recently announced a pilot test for protective bollards on bicycle lanes. A total number of five small bicycle lane sections will be equipped with different types of bollards to find out how effective and practical they are. For at least a year the city will test the bollards and evaluate the findings (Neff, 2022). At the same time Forester wrote about the importance and design criteria of physical barriers between cars and bicycles already in 1994 (Forester, 1994). In 2018, the ADFC (General German Bicycle Club) published a position paper for protected bicycle lanes, including a bollard type comparison (Allgemeiner Deutscher Fahrrad Club e. V., 2018). The CROW Design Manual for Bicycle Traffic also gives design guides on bollards and curbs including their dimensioning (de Groot & CROW kenniscentrum voor verkeer, 2016). This creates the scientific opportunity to identify the motives and reasons why cities like Munich do not refer to best practice examples and rather try to reinvent the wheel.

This offers the opportunity for further research. It is intended to refer to this issue in a consecutive master thesis which not only tries to answer the question from above, but also which infrastructural elements are in the interest of the citizens (cyclists and not-cyclists) of Munich and to what extent those can be implemented in the city.

Bibliography

- @Qr189 via Wikimedia Commons. (2013). Turn right on red. In (pp. Belgian sign indicating to cyclists that they may treat the red light as a give-way if turning right).
- ADFC Hamburg. (2019). *ADFC-Position: Radfahrstreifen und Schutzstreifen* Retrieved 19th of April from <u>https://hamburg.adfc.de/artikel/adfc-position-radfahrstreifen-und-</u> <u>schutzstreifen</u>
- Albert de la Bruheze, A. A., & Oldenziel, R. (2020). Cycling Cities: The Munich Experience.
- Allgemeiner Deutscher Automobil Club. (2018). Bike+Ride-Anlagen im Test I ADAC 2018 https://www.youtube.com/watch?v=YcJIUWV0hs4
- Allgemeiner Deutscher Fahrrad Club e. V. (2018). *ADFC Positionspapier Geschützte Rafahrstreifen*. <u>https://www.adfc.de/fileadmin/user_upload/Im-</u> <u>Alltag/Radverkehrsgestaltung/Download/Positionspapier_geschuetzte_Radfahrstreife</u> <u>n.pdf</u>
- Allgemeiner Deutscher Fahrrad Club e. V. (2020). *Modale Filter*. <u>https://www.adfc.de/fileadmin/user_upload/Expertenbereich/Politik_und_Verwaltung/</u> <u>Download/adfc_innorad_modale_filter_web.pdf</u>
- Allgemeiner Deutscher Fahrrad-Club e.V. (2019). So geht Verkehrswende. https://www.adfc.de/fileadmin/user upload/So geht Verkehrswende klein-2.pdf
- Amaral, P. (2022, 17th of March 2022). United Nations: New resolution urges countries to promote everyday cycling. European Cyclists' Federation. Retrieved 19th of April from <u>https://ecf.com/news-and-events/news/united-nations-new-resolution-urges-countries-promote-everyday-cycling</u>
- Andersen, A. V. (2016). Rain Makes the Light Go Green for Cyclists in the Danish City of Odense Retrieved 22nd of April from <u>https://stateofgreen.com/en/partners/state-of-green/news/rain-makes-the-light-go-green-for-cyclists-in-the-danish-city-of-odense/</u>
- Andersen, T. (2019). Prioritized green traffic light. In.
- Asano, J. (2017). Eco Cycle Underground Bicycle Parking. In.
- Asphalt Industry Alliance. (n.a.). Red asphalt in Sheffield.
- Autelitano, F., & Giuliani, F. (2021). Colored bicycle lanes and intersection treatments: International overview and best practices. *Journal of Traffic and Transportation Engineering* (*English Edition*), 8(3), 399-420. https://doi.org/https://doi.org/10.1016/j.jtte.2021.03.003
- Barth, S. (2013). Cambridge approves UK's first cycle-only green lights at notorious blackspot junction. Retrieved 22nd of April from <u>https://road.cc/content/news/90436-cambridge-approves-uks-first-cycle-only-green-lights-notorious-blackspot-junction</u>
- Baxter, B. (2021). Bicycle storage on a French train.
- BBC. (2021). Paris speed limit falls to 30km/h. Retrieved 22nd of April from https://www.bbc.com/news/world-europe-58385502
- Belz, J. B., Thorsten. Eggs, Johannes. Ermes, Bernd. Follmer, Robert. Gruschwitz, Dana. Kellerhoff, Jette. Pirsig, Tim. Roggendorf, Martina. (2020). Regionalbericht Stadt München, Münchner Umland und MVV-Verbundraum (Mobilität in Deutschland – MiD, Issue.
- Berg, N. (2016, 27th of September 2016). Lots to lose: how cities around the world are eliminating car parks. *The Guardian*. https://www.theguardian.com/cities/2016/sep/27/cities-eliminating-car-parks-parking
- Bezema, M. B., Mirjam. (n.a.). *Bicycle parking in the Netherlands*. <u>https://ecf.com/sites/ecf.com/files/Bezema.M_Bicycle_parking_in_the_Netherlands.p_df</u>

- Black, R. H., Niels; Loy, Philip; Mayo, Andy; Parkin, John; Strong, Mark; Taylor, David; Murray, Peter;. (2014). *INTERNATIONAL CYCLING INFRASTRUCTURE BEST PRACTICE STUDY*.
- Blume, B. (2019). "DeinRadschloss" Secure, digitally controlled cycle parking facilities in the Rhine-Ruhr public transport network (VRR). Deutsches Institut für Urbanistik. Retrieved 20th of April from <u>https://nationaler-</u> radverkehrsplan.de/en/projects/deinradschloss-secure-digitally-controlled-cycle
- Bondam, K. (2019). *The Bicycle and the Future of Mobility*. Retrieved 19th of April from https://cyclingsolutions.info/the-bicycle-and-the-future-of-mobility/
- Britain, C. E. o. G. (2014). Advanced Stop Line Cycling Embassy of Great Britain. https://www.cycling-embassy.org.uk/wiki/advanced-stop-lines
- Brüning, F. (2015, 29th of April 2015). Wie München zur Brutstätte für den Nazi-Terror wurde. *Süddeutsche Zeitung*. <u>https://www.sueddeutsche.de/muenchen/anfaenge-des-ns-</u> regimes-wie-muenchen-zur-brutstaette-fuer-den-nazi-terror-wurde-1.2455050
- Buczynski, A. (2018). *Green wave for cyclists*. Retrieved 22nd of April from https://ecf.com/news-and-events/news/green-wave-cyclists
- Bundesanstalt für Straßenwesen. (2019, 7th of January 2019). Grünpfeil nur für Radfahrer? https://www.bast.de/DE/Presse/Mitteilungen/2019/01-2019.html?nn=1497062
- Bundesministerium für Digitales und Verkehr. (2022). Nationaler Radverkehrsplan 3.0. <u>https://www.bmvi.de/SharedDocs/DE/Anlage/StV/nationaler-radverkehrsplan-3-</u> 0.pdf? blob=publicationFile
- Bunt & Associates Engineering. (2021). Bicycle Parking Design Guidelines.
- Campaign, C. C. (2020). Cambridge celebrates arrival of UK's first Dutch-style roundabout In.
- Canzler, W. K., Andreas. (2017, 2nd of April 2017). Autos in den Städten sind so was von gestern. ZEIT. <u>https://www.zeit.de/mobilitaet/2017-03/verkehrspolitik-auto-stadt-carsharing-oeffentlicher-nahverkehr</u>
- Cathcart-Keays, A. (2016, 5th of January). Where is the most cycle-friendly city in the world? *The Guardian*. <u>https://www.theguardian.com/cities/2016/jan/05/where-world-most-cycle-friendly-city-amsterdam-copenhagen</u>
- Charles Carnegie, F. K., Ed Lancaster. (2021). Cyclists love trains.
- Christian, W. (2016). Right turns at red lights trial for bicycles a success. Copenhagen Post. <u>https://cphpost.dk/?p=46769;%20https://4dm5g045gsvjsk8fhjih4k14-</u> wpengine.netdna-ssl.com/wp-content/uploads/2020/05/MORE-D2.3_WITHOUT-<u>CONFIDENTIAL-ANNEXE.pdf</u>
- City of Amsterdam. (2020). Best practices Inner City Bicycle Parking https://handshakecycling.eu/sites/default/files/Resource%20Documents/Amsterdam% 20Handbook%20Bicycle%20Parking.pdf
- City of Copenhagen. (2011). LED Lights in Asphalt. In.
- City of Copenhagen. (2018). Dynamic message signs for cyclists. In.
- City of Copenhagen Technical and Environmental Administration. (2011). GOOD, BETTER, BEST.
- Clarence, E. J. (2017a). After street transformation in Oslo. In O. T. J. t. Car-free (Ed.). vimeo.com.
- Clarence, E. J. (2017b). Before street transformation in Oslo. In O. T. J. t. Car-free (Ed.). vimeo.com: STREETFILMS.
- Colville-Andersen. (2010a). Foot rest in Copenhagen.
- Colville-Andersen. (2010b). *Holding On to Cyclists in Copenhagen* Retrieved 1st of April from <u>http://www.copenhagenize.com/2010/01/holding-on-to-cyclists-in-copenhagen.html</u>

- Colville-Andersen. (2011). *Flex Parking Shared by Bicycles and Cars* Retrieved 2nd of April from <u>http://www.copenhagenize.com/2011/08/flex-parking-shared-by-bicycles-</u> and.html
- Colville-Andersen. (2013). Traffic light countdown for cyclists. In.
- Colville-Andersen. (2014). *The MCA/13 Cargo Bike Parking Design* Retrieved 2nd of April from <u>http://www.copenhagenize.com/2014/02/cargo-bike-parking-design-copenhagenize.html</u>
- Colville-Andersen. (2016). Massive Passenger Increase After Bikes Allowed Free on Trains Retrieved 2nd of April 2022 from <u>http://www.copenhagenize.com/2016/11/massive-passenger-increase-after-bikes.html</u>
- Colville-Andersen, M. (2013, 6th of December 2013). New Bicycle Goodness in Copenhagen - and a Screw up *Copenhagenize*. <u>http://www.copenhagenize.com/2013/12/new-bicycle-goodness-in-copenhagen-and.html</u>
- Colville-Andersen, M. (2018). Copenhagenize: The Definitive Guide to Global Bicycle Urbanism. Island Press. https://books.google.de/books?id=H6dMDwAAQBAJ
- Copenhagenize Design. (2019a). *The 2019 Index*. Retrieved 28th of October from <u>https://copenhagenizeindex.eu/the-index</u>
- Copenhagenize Design. (2019b). *Bogotá*. Retrieved 2nd of April from <u>https://copenhagenizeindex.eu/cities/bogota</u>
- Crook, L. (2019). *World's largest bicycle park built below Utrecht train station*. dezeen. Retrieved 2nd of April from <u>https://www.dezeen.com/2019/09/12/worlds-biggest-bike-park-utrecht-central-station-ector-hoogstad-architecten/</u>
- Cycling Embassy of Great Britain. (2016). This week's Good Facility is a new cycleway on Hills Road in Cambridge. In: Cycling Embassy of Great Britain,.
- Cycling Embassy of Great Britain. (2020). Floating Bus Stop. In.
- Cycling Embassy of Great Britain. (n.a.-a). Advanced Stop Line In.
- Cycling Embassy of Great Britain. (n.a.-b). *Modal filter*. Retrieved 22nd of April from <u>https://www.cycling-embassy.org.uk/dictionary/modal-filter</u>
- Cycling Embassy of Great Britain. (n.a.-c). Modal Filter. In.
- de Groot, R., & CROW kenniscentrum voor verkeer, v. e. i. (2016). *Design Manual for Bicycle Traffic*. CROW. <u>https://books.google.de/books?id=FMZOtAEACAAJ</u>
- Deutsches Institut für Urbanistik. (2021). "Straßen des Lebens" Spanien hat neue städtische Tempolimits. Retrieved 22nd of April from <u>https://nationaler-</u> radverkehrsplan.de/de/aktuell/nachrichten/spanien-hat-neue-staedtische-tempolimits

Dutch Cycling Embassy. (2021). Best Practices Dutch Cycling.

- Enterprise Europe Network. (2019). Novel highly durable rubber safety profiles for rail-based traffic systems such as tram lines which make cycling safer in inner cities by closing gaps to prevent bike accidents. Retrieved 22nd of April from https://een.ec.europa.eu/partners/novel-highly-durable-rubber-safety-profiles-railbased-traffic-systems-such-tram-lines
- Eurometropole of Strasbourg. (2020). Eurometropole of Strasbourg Prototypes Cargo Bike Parking Racks In.
- European Transport Safety Council. (2018). Entrance to oneway road. In.
- European Transport Safety Council. (2021). Paris moves to 30 km/h across the city, as Brussels hails safety gains. In.
- Evenäs, O. (2019). Bicyle on bicycle highway. In.
- Fink, A. (2020). *Conducting research literature reviews : from the internet to paper* (Fifth edition. ed.). SAGE Publications, Inc.

- Forester, J. (1994). Road Design. In *Bicycle Transportation: A Handbook for Cycling Transportation Engineers* (pp. 0). The MIT Press. https://doi.org/10.7551/mitpress/1596.003.0010
- Garrad, J., Rissel, C., & Bauman, A. (2012). Health Beneftis of Cycling. In J. Pucher & R. Buehler (Eds.), *City Cycling* (pp. 31- 56). MIT Press. https://books.google.de/books?id=pvobngEACAAJ
- GIKEN. (2019). ECO Cycle. In. Tokyo.
- Great Britain Department for Transport. (2020). Cycle Infrastructure Design. T. S. Office.
- Halpern, C. S., Francesco; McArthur, Jenny. (2020). Road space re-allocation.
- Hembrow, D. (2013). Man cycling next to bollards in Groningen. In (pp. A through road in Groningen with shops on both sides. The cycle-path is segregated from cars by use of many solid bollards, each of which creates a serious danger for cyclists and reduces the effective width of the lane. On colliding with such a post, a cyclist will almost certainly fall and that fall could be onto the road where a secondary collision with a motor vehicle is possible. There is also no forgiving kerb on the other side of the cycle-path (left in this picture). Such posts should never be used to separate cycle-paths from roads).
- Herbst, M. (2020). Protective Lane with Pictogram. In.
- Hilbert, M. (2022, 9th of February 2022). Mehr Sicherheit: Smarte Erleuchtung für Geraer Radweg. Osttühringer Zeitung. <u>https://www.otz.de/regionen/gera/mehr-sicherheit-</u> smarte-erleuchtung-fuer-geraer-radweg-id234528501.html
- Hoe, N. (2018). *Street furniture for cyclists*. Retrieved 1st of April from <u>https://cyclingsolutions.info/street-furniture-for-cyclists/</u>
- Holeywell, R. (2016, 20.01.2022). They've Invented An Ingenious New Type Of Intersection That Could Save Lives. *HuffPost*. <u>https://www.huffpost.com/entry/dutch-junction_n_56a0260be4b0d8cc1098b7b3</u>
- Hull, A., & O'Holleran, C. (2014). Bicycle infrastructure: can good design encourage cycling? *Urban, Planning and Transport Research, 2*(1), 369-406. <u>https://doi.org/10.1080/21650020.2014.955210</u>
- Kearns, D. (2018). Free tools at University College Dublin. In.
- Kienzler Stadtmobiliar GmbH. (n.a.). Sammelgarage für 20 Fahrräder in Hamburg. In.
- Koppers, A. G., Jürgen; Leven, Tanja; Ruf, Stefanie; Hagemeister, Carmen. (2021). Radfahren bei beengten Verhältnissen – Wirkung von Piktogrammen und Hinweisschildern auf Fahrverhalten und Verkehrssicherheit. <u>https://www.svpt.uni-</u> wuppertal.de/de/home/forschung/projekte/radfahren-bei-beengten-verhaeltnissen.html
- Krattiger, J., (2022). Maxvorstadt: Hin und Her mit dem Radweg an der Seidlstraße. Abendzeitung München. muenchen.de/muenchen/stadtviertel/maxvorstadt-hin-und-her-mit-dem-radweg-ander-seidlstrasse-art-811820
- Laker, L. (2017). *Is this device the answer to tram track danger for cyclists?* Retrieved 22nd of April from <u>https://road.cc/content/news/215067-device-answer-tram-track-danger-cyclists</u>
- Littell, J., Corcoran, J., & Pillai, V. (2009). Systematic Reviews and Meta-Analysis (Vol. 5). https://doi.org/10.1093/acprof:oso/9780195326543.001.0001
- Marianne Weinreich, M. S. V. (2019). Traffic lights at superhighway in Copenhagen. In.
- Markert, S. (2021). *Paris führt fast überall Tempo 30 ein*. Tagesschau. Retrieved 10th of May from <u>https://www.tagesschau.de/ausland/europa/paris-tempolimit-103.html</u>
- Maus, J. (2013). Flex parking in Copenhagen-2 In: BikePortland.
- Metcalfe, J. (2014). This Dutch City Built a Glowing 'Van Gogh' Bike Path for Psychedelic Cyclists. *Bloomberg*. <u>https://www.bloomberg.com/news/articles/2014-11-14/this-dutch-city-built-a-glowing-van-gogh-bike-path-for-psychedelic-cyclists</u>

- Metcalfe, J. (2016). Poland Tests a Self-Sufficient, Glow-in-the-Dark Bike Path. *Bloomberg*. <u>https://www.bloomberg.com/news/articles/2016-10-11/a-glowing-bike-path-that-s-charged-by-the-sun-in-poland</u>
- Meunier, A. (2015). A view of the Champs Elysees with the Arc de Triomphe on the background during the car free day on September 27, 2015 in Paris, France. Today between 11am to 6pm Central Paris is to go car free for the day, private cars with petrol or diesel engines are banned and only electric powered private vehicles will be allowed in an attempt to persuade residents to tackle pollution. The event comes two months before the UN climate change conference is due to be held in Paris. In: Getty Images.
- Monbiot, G. (2019, 7th of March 2019). Cars are killing us. Within 10 years, we must phase them out. *The Guardian*. <u>https://www.theguardian.com/commentisfree/2019/mar/07/cars-killing-us-driving-environment-phase-out</u>
- National Association of City Transportation Officials. (2014). Two-Stage Turn Queue Boxes. In.
- Neff, B. (2022). Stadt testet erstmals geschützte Radwege. Süddeutsche Zeitung. https://www.sueddeutsche.de/muenchen/muenchen-verkehr-protected-bike-lanesfahrrad-1.5560467
- Nieuwenhuijsen, M., Bastiaanssen, J., Sersli, S., Waygood, E. O. D., & Khreis, H. (2019). Implementing Car-Free Cities: Rationale, Requirements, Barriers and Facilitators. In M. Nieuwenhuijsen & H. Khreis (Eds.), *Integrating Human Health into Urban and Transport Planning: A Framework* (pp. 199-219). Springer International Publishing. https://doi.org/10.1007/978-3-319-74983-9_11
- Niska, A. (2010, 2010). The importance of winter maintenance for cyclists PIARC 13th international winter road congress, from February 8 to 11, 2010, Québec, Paris. http://urn.kb.se/resolve?urn=urn:nbn:se:vti:diva-5332
- Noussan, M. (2019). FEEM Working Paper Effects of the Digital Transition in Passenger Transport - an Analysis of Energy Consumption Scenarios in Europe.
- Odense Municipality. (2018). Rain sensor in Odense.
- Peters, A. (2019). What happened when Oslo decided to make its downtown basically car-free? Retrieved 2nd of April from <u>https://www.fastcompany.com/90294948/what-happened-</u>when-oslo-decided-to-make-its-downtown-basically-car-free

Phil Alden, R. (1989). Field Of Dreams C. G. Lawrence Gordon;

- Pinder, M. (2020). Clearly visible bicycle street. In.
- Powell, G. (2021). Build It And They Will Come; Why Infrastructure Should Come First. *Forbes* Magazine, 2022(12th of April). <u>https://www.forbes.com/sites/grantpowell/2021/03/03/build-it-and-they-will-come-</u> <u>why-infrastructure-should-come-first/?sh=5bbcf8557e9d</u>
- Rawsthorn, A. (2013a). An angled trash can on a stretch of the Copenhagen Cycle Super Highway is for those in a hurry. In.
- Rawsthorn, A. (2013b, 23rd of June 2013). Bicycle Lanes for Multitudes. *The New York Times*. <u>https://www.nytimes.com/2013/06/24/arts/design/bicycle-lanes-for-multitudes.html</u>
- Reid, C. (2018). Data From Millions Of Smartphone Journeys Proves Cyclists Faster In Cities Than Cars And Motorbikes. Retrieved 20th of May from <u>https://www.forbes.com/sites/carltonreid/2018/11/07/data-from-millions-of-</u> <u>smartphone-journeys-proves-cyclists-faster-in-cities-than-cars-and-</u> <u>motorbikes/?sh=1c6da6b93794</u>
- Rérat, P. (2020). Cycling to Work: An Analysis of the Practice of Utility Cycling. Springer International Publishing. <u>https://books.google.de/books?id=x2cNEAAAQBAJ</u>

- Ridler, F. (2020). New Smart traffic lights go green for cyclists: AI tech that prioritises two wheels over four is set for trials at junctions in London and three other cities (despite many bikers ignoring red lights anyway). *Dailymail*. <u>https://www.dailymail.co.uk/news/article-8830297/New-Smart-traffic-lights-turn-</u> green-cyclists.html
- Rodriguez, J. F. (2015). Cyclist Counter. In.
- Rohwetter, M. (2022, 12th of March 2022). Elektrisch in die Vergangenheit. Zeit. https://www.zeit.de/2022/10/elektromobilitaet-nachhaltigkeit-e-autos-groesseumweltschutz
- Schiller, B. (2016). When It Rains, Rotterdam's Bikers Get To Go Through Lights Faster. *Fast Company*. <u>https://www.fastcompany.com/3055334/when-it-rains-rotterdams-bikers-get-to-go-through-lights-faster</u>
- Schimek, P. (2018). Bike lane with door buffer in Cleveland. In.
- Schröter, B., Hantschel, S., Koszowski, C., Buehler, R., Schepers, P., Weber, J., Wittwer, R., & Gerike, R. (2021). Guidance and Practice in Planning Cycling Facilities in Europe— An Overview. Sustainability, 13(17), 9560. <u>https://www.mdpi.com/2071-1050/13/17/9560</u>
- Seppäla, M. (2017). Inverted-U with Chain. In.
- Seppälä, M. (2017). Public bicycle racks: The Good, the Bad and the Ugly. *urban independence*. <u>https://www.bikecitizens.net/public-bike-racks/</u>
- Siemens Schweiz AG. (2021). Eine Gondelbahn für Fahrräder. *insight*. <u>https://assets.new.siemens.com/siemens/assets/api/uuid:ea3cc2f8-3096-40d7-b792-</u> a8c1decc85f1/2021-01-aw-eine-gondelbahn-fuer-fahrraeder.pdf
- Slaughter, J. (2020). Underground Bicycle Parking is Amazing [Video]. https://www.youtube.com/watch?v=9HdqTZs3vjU&t=280s
- Statistische Ämter des Bundes und der Länder. (2022). Unfallatlas. Retrieved 16.03.22 from <u>https://unfallatlas.statistikportal.de/</u>
- Strabag. (2016). Glow-in-the-Dark Bike Path. In.
- Sutton, M. (2016). Oslo's updated cycling network investment comes in at Kr13.8 billion and 510km. Retrieved 21st of May from https://cyclingindustry.news/oslocycling/
- Transport for London. (2014). LONDON CYCLING DESIGN STANDARDS. Transport for London,
- Tranter, P. (2012). Effective speed: Cycling because it's faster. City Cycling, 57-74.
- Tulenheimo, M. (2021). Talvi. In. Flickr.com.
- Tusl, F. K. E. L. M. (2016). BIKES AND TRAINS: 7 BASIC SERVICES THAT GIVE CYCLISTS A SMILE.
- Tvilight. (2022). *Motion Sensor Smart Street Lighting in Belgium*. Retrieved 19th of April from <u>https://tvilight.com/motion-sensor-smart-street-lighting-belgium/</u>
- Umweltbundesamt. (2021). *Emissionsquellen*. Retrieved 28th of May from <u>https://www.umweltbundesamt.de/themen/klima-energie/treibhausgas-</u>emissionen/emissionsquellen#energie-verkehr
- United Nations. (2021, 23rd of February). Climate Change 'Biggest Threat Modern Humans Have Ever Faced', World-Renowned Naturalist Tells Security Council, Calls for Greater Global Cooperation <u>https://www.un.org/press/en/2021/sc14445.doc.htm</u>
- Valderrama-Meiner, A. (2019a). Bicycle Lift. In.
- Valderrama-Meiner, A. (2019b). *CycloCable Trondheim's Lift for Bicycles*. Retrieved 18th of March from <u>https://opensourcelab.dfki.de/cyclocable-trondheims-lift-for-bicycles/</u>
- Wagenbuur, M. (2011). Dutch Intersection. In.
- Wagenbuur, M. (2013). Wayfinding signs in Hertogenbosch. In.

- Wagenbuur, M. (2014, 23.02.2014). Junction design in the Netherlands. *BicycleDutch*. https://bicycledutch.wordpress.com/2014/02/23/junction-design-in-the-netherlands/
- Walker, J. (2012, 21st of September). the photo that explains almost everything (updated!). *Human Transit.* <u>https://humantransit.org/2012/09/the-photo-that-explains-almost-</u> <u>everything.html</u>

Yanan, W. (n.a.). The construction took almost five years. In.

Zweirad-Industrie-Verband e.V. (2022). Marktdaten Fahrräder und E-Bikes 2021 https://www.ziv-

zweirad.de/fileadmin/redakteure/Downloads/Marktdaten/ZIV_Marktdatenpraesentatio n 2022 fuer Geschaeftsjahr 2021.pdf

Appendix

Appendix 1

Bicycle Highways

Description

Bicycle highways are long-distance bicycle paths that connect cities or urban centers. They are wider than regular bicycle paths and should contain as little stops as possible. Through their directness and the omission of stops they allow fast travel from A to B (Bundesministerium für Digitales und Verkehr, 2022; de Groot & CROW kenniscentrum voor verkeer, 2016).



Figure 3: Woman cycling on a wide bicycle highway (Evenäs, 2019)

Initial Issue

Connections between cities and urban centers sometimes only exist in the form of regular roads with often high-speed limits, creating a non-inviting and dangerous surrounding for cyclists.

Example

Mulheim an der Ruhr to Essen (Germany) Leuven to Brussels (Belgium) Arnhem to Nijmegen (Netherlands)

Stepped Bicycle Paths

Description

Stepped bicycles paths are physically elevated from neighboring roads and thereby physically separate cyclists from motorized traffic users. When running parallel to a walkway there should be another (smaller) step between pedestrians and cyclists (Black, 2014).

Initial Issue

Non-apparent bicycle lanes could onpurpose or accidentality be used by



Figure 4: Stepped bicycle path on Hills Road in Cambridge (Cycling Embassy of Great Britain, 2016)

motorized road users for parking or as an additional lane, resulting in an uncomfortable and hazardous situation for cyclists.

Example

Copenhagen (Denmark) Utrecht, Netherlands Stockholm (Sweden)

Bicycle Streets (Highlighted)

Description

Bicycle streets are a special legal and urban planning element that grants cyclists additional rights compared with motorized road users. For better recognition by motorized road users and cyclists, roads can be fully painted leaving a gap left and right to prevent dooring (Colville-Andersen, 2018; Dutch Embassy, 2021). Cycling In the Netherlands usually dyed asphalt is used to generate the red appearance (de Groot & CROW kenniscentrum voor verkeer, 2016).



Figure 5: Group of people cycling on a highlighted bicycle street (Pinder, 2020)

Initial Issue

Bicycle streets are often just marked by a sign at the beginning and the end of the street and do not differ enough from any other road.

Example

Utrecht (Netherlands) Amersfoort (Netherlands) Bremen (Germany)

Cobblestone Cover

Description

Cobblestones are covered by a layer of asphalt, wood or a completely reconstruct with a different type of paving stones to create an even and grippy bicycle strip (Black 2014, Colville-Andersen 2014). Existing cobblestones do not have to be removed entirely and can be conserved.

Initial Issue

Cobblestones are uncomfortable to ride can create a slippery surface when wet.

Example Seville (Spain) Copenhagen (Denmark)



Figure 6: Rebuilt cobblestone street with an even bicycle strip (Colville-

Heated Bicycle Paths

Description

By running (waste) heat of local industries through pipes underneath the bicycle paths, they can be heated and cleared from snow and ice (Boffey 2018).

Initial Issue

Winter service is a cost and timeconsuming effort to provide a safe and working bicycle infrastructure.

Example

Krommenie (Netherlands) Wageningen (Netherlands)

Buffer Space

Description

Implementing a save space between bicycle paths and motorized road users, signposts, and other infrastructural elements, helps to reduce collisions and dooring accidents. An often used distance is 0.50m (Schröter et al., 2021).

Initial Issue

Cyclists are exposed to the risk of dooring or collision with lamp posts etc. if bicycle paths pass them close by. <u>Example</u> Cleveland (USA) Berlin (Germany)



Figure 8: Buffer space protects cyclists from dooring (Schimek, 2018)



Figure 7: Woman on heated bicycle path in Wageningen Schiffer 2015)

PV Bicycle Path

Description

Instead of asphalt, special photovoltaic panels are used to pave bicycle paths. This allows the harvest of solar energy without large additional environmental interventions (Furtula 2021).

Initial Issue

Photovoltaic and solar parks often require a large scale to be efficient and thereby portray a large interference in the environment.

Example

Maartensdijk (Netherlands)

Bollards

Description

Vertical bollards are used to physically and visually separate bicycle lanes from other modes of transport. They can be designed in different heights and out of materials as plastic, steel, or concrete. They are a cheaper solution than stepped bicycle lanes and can be used as a temporary measure. Depending on the solution they can function as a strict barrier or leave the possibility of being overrun by a car (Black 2014, de Groot and CROW kenniscentrum voor verkeer 2016).

Initial Issue

Physically not separated bicycle lanes can easily be used by motorized road users for parking or (accidentally) used as an additional drive lane.

Example

Stockholm (Sweden) Seville (Spain) Nantes (France)



Figure 9: Cyclists on PV bicycle path in Noord-Holland (Furtula 2021)



(Hembrow, 2013)

Figure 11: Green bollard design in Vancouver (Engel 2019)

Self-Illuminating Bicycle Paths

Description

Self-illuminating bicycle paths use an asphalt mixture that contains phosphors. Because of their physical properties, they absorb sun light and emit it throughout the night in form of a blue light. This makes bicycle paths not only more visible to all road users however also creates a safer psychological feeling to cyclists. The idea is based on an art installation by Daan Roosegaarde from 2014 (Metcalfe, 2014, 2016).



Figure 12: Self-illuminating bicycle path and walkway in Lidzbark Warminski (Strabag, 2016)

Initial Issue

Poor lighting of bicycle paths and lanes can lead to overseeing obstacles that block the path for cyclists.

Example

Lidzbark Warminski (Poland) Eindhoven (Netherlands)

Cycle-Contra Flow

Description

Cycle-contra flow lets cyclists travel against the direction of a one-way road. This allows cyclists to travel on a more extensive network than motorized road users and makes travel times shorter by improving the connectivity (Black, 2014; Dutch Cycling Embassy, 2021). Standards for the opening of one-way roads to cyclists differ from country to country (Halpern, 2020).

Initial Issue

One-way roads are often used to direct motorized road users through a city in a controlled way. Yet, it impairs the bicycle network to the same extent.

<u>Example</u>

Munich (Germany) Utrecht (Netherlands) Oslo (Norway)



Figure 13: Entrance to one-way road in a residential area (European Transport Safety Council, 2018)

Use of color

Description

Separating bicycle paths and lanes from walkways and streets by color can have a large impact on safety and comfort of cyclists. Different colors clearly mark bicycle lanes as such and thereby minimize the misuse of other road users. Colors additionally work as a guide for directions. The color type is depended on the aspired effect and/or the overall color scheme used in the city/country (Autelitano & Giuliani, 2021; Black, 2014). Example for color effects: Creating awareness and improving safety in Figure 14: Red-dyed asphalt for bicycle lane intersections is usually achieved with blue (Asphalt Industry Alliance, n.a.) or red bicycle lanes (Autelitano & Giuliani, 2021).



Initial Issue

Bicycle paths and lanes often blend in with regular streets and walkways. This can lead to serious incidents when pedestrians or motorized road users use the bicycle infrastructure.

Example

Netherlands (national level) Berlin (Germany) New York (USA)

Pictograms

Description

Pictograms are mostly used when physically separated bicycles paths are not applicable, and a mixed traffic must be adapted. With the right use of pictograms cycling can not only be made more convenient but also create a objectively subjectively and safer surrounding for cyclists (Koppers, 2021).

Initial Issue

Because of spatial limitations cyclists must often share traffic space with other



Figure 15: Bicycle pictogram on a protective bicycle lane (Herbst, 2020)

road users. Mixed traffic can lead to confusing and dangerous situations if the rights of each road users are not clear.

Example Copenhagen (Denmark) Berlin (Germany) Utrecht (Netherlands)

Appendix 2

Dutch Intersections (Separated Intersection)

Description

Dutch intersections separate motorized road users and cyclists in the intersection area, making crossings for cyclists safer. Motorized road users have more time to look out for cyclists, the safety curb provides additional protection and by keeping an appropriate curve radius, cyclists do not have to slow down drastically (de Groot & CROW kenniscentrum voor verkeer. 2016: Holeywell, 2016; Wagenbuur, 2014).



Figure 16: Rendering of a Dutch Intersection (Wagenbuur, 2011)

Initial Issue

Regular intersections do not provide enough time for cyclists to be seen by right-turning motorized road users and have little to no physical separation at the crossings.

Example

Loevenhoutsedijk – Brailledreef in Utrecht (Netherlands) Kardinaal de Jongweg – Meester Tripkade in Utrecht (Netherlands) Justitiestraat – Mechelsesteenweg in Antwerp (Belgium)

Two-stage opposed turn

Description

Two-stage opposed turn improve the safety of left turning cyclists for the cost of trip time on larger intersections. In the first stage cyclists that want to turn left follow the road ahead and cross the intersecting road. After the crossing cyclists come to a hold on the right and turn their bicycle 90 degrees. They are now ahead of the waiting line of the intersecting road. In the second stage they wait for the green signal of the



Figure 17: Two-stage opposed turn with painted waiting box (National Association of City Transportation Officials. 2014)

intersecting road and go ahead. For a successful two-stage opposed turn it is required that enough and save waiting space for cyclists is provided and that all necessary traffic lights can be seen by cyclists (Allgemeiner Deutscher Fahrrad-Club e.V., 2019; Black, 2014).

Initial Issue

Cyclists must cross one or multiple lanes to make their way to the left-turn-lane ahead of an intersection. With busy intersections they must wait in the exposed center of the crossing in between the passing motorized road users until they can fully turn left.

Example

Berlin (Germany) Stockholm (Sweden) Munich (Germany)

Advanced Stop Lines (ASL)

Description

When cyclists and motorized road users approach a stop signal at a traffic light the stop line for cars or trucks is set further back than for cyclists. This allows cyclists to move ahead of the cars and make themselves visible for car drivers. Though, ASL only create a benefit during red light phases or if early start phases for cyclists are implemented (ADFC Hamburg, 2019; Black, 2014; Britain, 2014; de Groot & CROW kenniscentrum voor verkeer, 2016).



Figure 18: Filled advanced stop lines (Cycling Embassy of Great Britain, n.a.-a)

Initial Issue

Cyclists can be easily overseen by motorized road users. Especially right turning traffic is a risk to ongoing cyclists.

Example

Utrecht (Netherlands) Berlin (Germany) Copenhagen (Denmark)

Roundabouts with Bicycle Priority

Description

Roundabouts with external paths work like Dutch intersections because cyclists are separated from other road users in the crossing area. At the exits of the intersection, at which cars or trucks must cross the continuing bicycle path, cyclists are prioritized. This allows a comfortable and continues cycle flow (Black, 2014; de Groot & CROW kenniscentrum voor verkeer, 2016). If well planned, roundabouts take up as much space as regular intersections,



Figure 19: "Dutch style" roundabout in Cambridge (*Campaign, 2020*)

provide more greenery and have less operational costs due to the fact that no traffic lights must be serviced and operated (Dutch Cycling Embassy, 2021).

Roundabouts, especially multi-laned, represent a vast safety problem for cyclists. Motorized road users usually go at greater speeds than cyclists and visibility is limited. This is an essential issue when cars or trucks exit the roundabout because they could easily oversee cyclists.

Example

Jægersborg Alle – Bernstorffsvej in Copenhagen (Denmark), Hindersteinlaan – De Tol in Utrecht (Netherlands), Plesmanweg – Nieuwe Parklaan in The Hague (Netherlands)

Free Right Turn

Description

The free right turn signage – in use for motorized road users already – allows cyclists to turn right independently of the traffic light signal (Black, 2014; Bundesanstalt für Straßenwesen, 2019; Christian, 2016).

Initial Issue

Despite availability of bicycle paths and the lack of cross traffic, right-turning cyclists must wait at intersections, prolonging trip times.



Figure 20: Turn on red sign in Belgium (@Qr189 via Wikimedia Commons, 2013)

Example

Brussels (Belgium) Copenhagen (Denmark) Paris (France)

Traffic Lights for Cyclists

Description

Installing traffic lights for cyclists improves comfort (not having to contort to see car traffic lights) and can be used to prioritize or control cycling flows separately of other road users (Black, 2014; de Groot & CROW kenniscentrum voor verkeer, 2016).

Initial Issue

Traffic lights are usually designed to meet the need for motorized road users (height, orientation) and can thereby be hard to see by cyclists (e.g., in two-stage opposed left turn). Additionally, unseparated traffic lights do not allow to separately control car and bicycle flows.



Figure 21: Traffic lights at superhighway in Copenhagen (Marianne Weinreich, 2019)

<u>Example</u> Amsterdam (Netherlands) Berlin (Germany) Cambridge (United Kingdom)

Green Wave

Description

The green wave – already standard for motorized road users – improves traffic flow across main artilleries for cyclists by turning traffic lights at intersections to green according to speeds of cyclists (e.g. 20 km/h in Copenhagen) (Colville-Andersen, 2018; Schiller, 2016). Trip durations can be reduced by up to 30 % through green waves (Buczynski, 2018).

Initial Issue

Stop-and-go traffic for cyclists is prolonging trip times and is energy intensive because the bicycle must be continuously accelerated by the cyclists.

Example

Nørrebrogade in Copenhagen (Denmark) Valencia Street in San Francisco (USA) Raadhuisstraat in Amsterdam (Netherlands)

Cyclists Only Green

Description

Longer and/or earlier green light periods for cyclists allow for shorter travel times and lead to a more save intersection crossing. Cyclists can start ahead and make themselves more visible to motorized road users. At the same time travel times for cars are enlarged because longer stops are required, making cycling more attractive and showing a mode favor through officials (Barth, 2013; Ridler, 2020).



Figure 22: Green light for cyclists while cars have to wait (Andersen, 2019)

Initial Issue

Intersections are the main site for accidents with the participation of cyclists.

Example

Hills Road in Cambridge (United Kingdom) City of Assen (Netherlands) Gyldenløvesgade in Copenhagen (Denmark)

Traffic Light Indicator

Description

Located approximately a hundred meters ahead of an intersection with traffic lights, LEDs embedded in the bicycle path indicate if a cyclist can make the green light phase according to a reference speed. Depending on the color of the light the cyclist can either speed up to make the green phase or slow down if the traffic lights are already red.

Initial Issue

When approaching a traffic signal, cyclists can usually not tell if they make a green phase or not. Often a little acceleration could lead to making a green light.

Example Odense (Denmark) Rotterdam (Netherlands) Copenhagen (Denmark)



Figure 23: LED lights embedded in asphalt (City of Copenhagen, 2011)

Traffic Light Timer

Description

A timer installed at the traffic light indicates cyclists how long a green or red traffic light signal will last. Cyclists can adapt their speed in advance depending on the countdown time and patiently wait at a red light (M. Colville-Andersen, 2013; Colville-Andersen, 2018; de Groot & CROW kenniscentrum voor verkeer, 2016).

Initial Issue

Without knowing how long a red traffic light will last, the temptation of running the red light will grow. Ahead of the intersection a speed adaption in dependency of the light phase is difficult.

Example

Frederiksberg (Denmark) Copenhagen (Denmark) Amsterdam (Netherlands)



Figure 24: Traffic light countdown for cyclists (Colville-Andersen, 2013)

Modal Filter

Description

Modal filters represent a barrier that only allows pedestrians and cyclists to continue their travels on a street. A modal filter can be used to hinder motorized road users from reaching pedestrian zones, make streets unattractive for cars or to limit through traffic in bicycle streets (Allgemeiner Deutscher Fahrrad Club e. V., 2020; Black, 2014; Cycling Embassy of Great Britain, n.a.-b).

Initial Issue

Without modal filters streets are open to all road users without prioritizing certain modes.

Example

Houten (Netherlands) Stockholm (Sweden) Cambridge (United Kingdom)



Figure 25: Modal filter, location unknown (Cycling Embassy of Great Britain, n.a.-c)

Appendix 3

Bicycle Racks

Description

Bicycle racks are versatile in their design. One design that proved itself space and cost efficient, provides secure locking possibilities and does not necessarily damage the bicycle if it falls over, is the "Sheffield Stand" or "Inverted-U" (Bunt & Associates Engineering, 2021; Great Britain Department for Transport, 2020). It is a simple, sometimes tubular, ushaped, or rectangular metal stand. Two bicycles can be lent against the parking rack and locked to the Additionally, some of the parking racks



stand. Figure 26: Inverted-U with a frame lock chain (Seppäla, 2017)

are equipped with a chain which allows bicycles with an integrated frame lock to be fixed to the stand (Seppälä, 2017).

Initial Issue

Some bicycle parking racks are designed in such a way, that they do not provide enough stand or possibilities to lock the bicycle. Some bicycle stands damage the bicycle if they fall over (e.g., "wheel bender").

Example

Helsinki (Finland) Munich (Germany) Copenhagen (Denmark)

Secure parking & parking lockers

Description

With the rise of costly electrical bicycles the need for secure bicycle parking facilities increases (Zweirad-Industrie-Verband e.V., 2022). There are various solutions for secure parking of bicycles which mainly differ in their size. While there are small boxes in which only one individual bicycle can be parked, there are other solutions with which multiple bicycles can be stored in an enclosed encounter. Parking spots can either be booked in advance or the at locker. Access can be granted through a pin code, a member card or through the smartphone (Bezema, n.a.; Blume, 2019; (Kienzler Stadtmobiliar GmbH, n.a.) Bunt & Associates Engineering, 2021).



Figure 27: PIN-code accessible locker for 20 bicycles

Bicycles, especially electric bicycles, are often very costly and therefore not suitable for taking it for daily travels to public transport stations or other public destinations.

Example

Oberhausen-Sterkrade – Single parking boxes (Germany) Hoheluftbrücke in Hamburg – Two-story parking racks (Germany) Hockney in London – Residential parking boxes (United Kingdom)

Automated Parking

Description

Automated parking garages are either underground or aboveground. Cyclists push their bicycle into an opening, pay or identify their subscription to the service and the bicycle is automatically stored in the garage. The bicycle can be returned in the same way (GIKEN, 2019; Siemens Schweiz AG, 2021).

Initial Issue

Parking garages and other parking facilities are often very space intensive and can therefore not be constructed at every location.



Figure 28: Entrance to automated underground bicycle parking (Asano, 2017)

Example

Tokyo (Japan) Halle/Saale (Germany) Třinec (Czech Republic)

Parking Garage

Description

Like car parking garages, bicycle parking garages are large scale parking facilities. They can be accessed either for free, through a subscription-based model or a daily payment. They offer large supply, qualitative and secure parking (Dutch Cycling Embassy, 2021). The largest bicycle garage offers more than 12.000 parking spaces (Crook, 2019). Bicycle garages are usually found at locations of great demand (e.g., public transport stations) and can either be solely designed for bicycles or offer a



Figure 29: Utrecht parking garage (Yanan, n.a.)

mix use of cars and bicycles (Crook, 2019). For a high workload it is important that their usage is simple, convenient and fast (Slaughter, 2020).

Public transport stations are locations of large demand and great flow of travelers. Large scale parking facilities are required to process the demand.

Example

Utrecht Central (Netherlands) Station Houten (Netherlands) Münster Hauptbahnhof (Germany)

Flex Parking

Description

Flex parking zones can be used to allow for additional parking capacities to cover peak hours for cyclists throughout the day e.g., for grocery stores or offices. At night or whenever required they can be used as car parking e.g., for residents (Black, 2014; City of Amsterdam, 2020; Colville-Andersen, 2011).

Initial Issue

Parking spots are static infrastructures that cannot be changed to meet temporal demand changes.



Figure 30: Explanation of the rights at a flexible parking zone (Maus, 2013)

Example

Kinkerstraat in Amsterdam (Netherlands) Gerard Douplein in Amsterdam (Netherlands) Nordre Frihavnsgade in Copenhagen (Denmark)

Remove Car Parking

Description

While not being an infrastructural element, removing car parking space can have multiple benefits. Depending on the size, gained space can be reallocated for pedestrian zones, bicycle lanes or bicycle parking (Nieuwenhuijsen et al., 2019). It also makes taking a car to the inner city less attractive because of the lack of parking facilities while making cycling and inner cities more appealing (Berg, 2016; Peters, 2019).



Figure 31: Before Oslo removed car parking spots (Clarence, 2017b)

Parking spots take up large amounts of public space that could be used for other purposes. In fact, cars are usually parked for about 23 hours a day, taking away useful space (Rohwetter, 2022).

Example

Oslo (Norway) Paris (France) Barcelona (Spain)

AFTER

Figure 32: After Oslo removed car parking spots (Clarence, 2017a)

Cargo Bike Parking

Description

Cargo bike parking spots offer parking possibilities that meet the requirements of cargo bicycles and tri-wheel bicycles. It is important that those parking spots are kept free of regular bicycles. In enclosed parking facilities electric power outlets can be provided to charge electric cargo bicycles (Colville-Andersen, 2014; Colville-Andersen, 2018; Great Britain Department for Transport, 2020).



Figure 33: Cargo bike parking in Strasbourg (Eurometropole of Strasbourg, 2020)

Initial Issue

Cargo bicycles are increasing in numbers, yet designated parking facilities are often missing.

Example

Central Station in Malmö (Sweden) Manor Place in Dublin (Ireland) Place Dauphine in Strasbourg (France)

Bicycle Storage on PT

Description

Easy to use bicycle storage on public transport, especially regional trains, allows commuters to take their private bike to and from the trains station for the last mile travel. Additionally, it can create a greater customer base to train operators as seen by the Danish railway operator (Colville-Andersen, 2016; Tusl, 2016).

Initial Issue

Trains are usually designed to transport great numbers of passengers at a comfortable level. Transporting bicycles is often difficult because required infrastructures onboard are missing.




Figure 34: Bicycle storage on a French train (Baxter, 2021)

Example

Intercity Berlin by NS International (Netherlands/Germany) SBB/Swiss Railway (Switzerland) SNCB/Belgium Railway (Belgium) (Charles Carnegie, 2021)

Appendix 4

Car-free city

Description

The idea of car free cities is to (fully) ban motorized road users from (inner-) cities. Thereby urban space can be dedicated to active modes of transport, especially pedestrians. and create a save environment for all vulnerable groups (Nieuwenhuijsen et al., 2019). A step towards a car-free city is a periodical/permanent street closings to motorized road users (Copenhagenize Design, 2019b).



Figure 35: Monthly car-free Sunday on the Champs Elysees in Paris (Meunier, 2015)

Initial Issue

Cars take up large amounts of inner-city

areas, either through driving or parking, pollute and emit noise.

Example

Bogota (Columbia) Oslo (Norway) Ghent (Belgium)

30 km/h Streets and Zones

Description

In 30 km/h street or speed zones, speed limits are set to 30 km/h. This allows the coexistence of cyclists and motorized road users on the same road. Additional bicycle infrastructure is not necessarily required (BBC, 2021; Deutsches Institut für Urbanistik, 2021). Cities like Paris set the speed limit of all streets to 30 km/h with a few exceptions on major roads (Markert, 2021).

Initial Issue

With speeds over 30 km/h it is usually required to have separate bicycle infrastructure. Without separate



Figure 36: Tempo 30 zone in Paris with note about cyclists (European Transport Safety Council, 2021)

infrastructure the risk and the severeness of accidents at greater speeds increases.

Example Paris (France) Brussels (Belgium) Madrid (Spain)

Floating Bus Stops

Description

The floating bus stop aims to reduce conflicts between pedestrians/bus passengers and cyclists by routing the bicycle path between walkway and bus stop. Pedestrians must cross the bicycle path as if they would cross a street. Thereby, cyclists do not need to slow down. After crossing, pedestrians can wait for public transit on a sufficiently sized bus stop island. Disembarking pedestrians do not immediately step on cycle paths rather than wait for clearance on the island. If necessary, zebra crossings can be placed to improve the safety of pedestrians. It is import that the



Figure 37: Floating bus stop in Stratford, London (Cycling Embassy of Great Britain, 2020)

cycle paths are both physically and optically highlighted (Black, 2014; Colville-Andersen, 2018).

Initial Issue

Bus stops constitute a great conflict region for cyclists and bus passengers.

Example Berlin (Germany) Stockholm (Sweden) Houten (Netherlands)

Automated Streetlights (Smart Streetlights)

Description

Streetlights are automatically activated when cyclists pass by, creating a safe environment for cyclists and having a demand-controlled energy consumption. Smart streetlights can also detect when, how fast and how many cyclists pass a street (Hilbert, 2022; Tvilight, 2022).

Initial Issue

Traffic lights are a source for redundant energy consumption, maintenance costs and light pollution. Yet, they are essential for comfortable and save cycling.

Example Port of Moerdijk (Netherlands) Gera (Germany) Mechelen (Belgium)

Wayfinding & Traffic Signs

Description

Wayfinding is key to cyclists that do not frequently or just recently started using the bicycle (Black, 2014). It enables an easy way of getting from A to B without the need to look up routes in advance. A city wide/regional wayfinding system must be coherent and self-explanatory. Traffic signs must be readable for cyclists (height, size) and stand out of traffic signs for other road users. Different routes through the city or intercity can be marked by names, numbers, or color. Good wayfinding is essential for a stress free, save and



Figure 38: Simple wayfinding in Hertogenbosch (*Wagenbuur, 2013*)

simple guidance in case of detours and road closings (Great Britain Department for Transport, 2020).

Initial Issue

Wayfinding is an often-neglected element in bicycle infrastructure. Cyclists that do not cycle frequently have to look up their route in advance or on the go. In the instance of detours, cyclists are often forgotten about and must figure out their own way around the road closings.

Example

Utrecht (Netherlands) Stockholm (Sweden) Amsterdam (Netherlands)

Prioritized Maintenance on Main Artilleries

Description

While not being an infrastructural element, prioritizing maintenance (e.g., cleaning, winter service) is key to enable good cycling conditions throughout the entire year. Especially during the winter season, main artilleries must be cleared frequently and already in the morning to allow people to conveniently commute to work (Colville-Andersen, 2018; Niska, 2010).

Initial Issue

Regular streets are often prioritized in the winter/autumn maintenance service of cities, leaving commuting cyclists behind.



Figure 39: Cyclist on cleared bicycle path in winter (Tulenheimo, 2021)

Example Copenhagen (Denmark) Oulu (Finland) The Hague (Netherlands)

Rain-Sensors

Description

Rain sensors spread across the street network can detect beginning rain and initiate a green wave on main artilleries to shorten their travel times (Andersen, 2016; Colville-Andersen, 2018).

Initial Issue

Cyclists are particularly exposed to weather changes compared with car drivers.

Example

Rotterdam (Netherlands) Groningen (Netherlands) Odense (Denmark)

Tram Track Fillers

Description

Filling elements made of springs, elastic plastic or rubber are used to fill the tram track gaps and thereby creating a smooth and save surface for cyclists. The filling element can be pushed down or driven over by the tram trains because of their weight (Black, 2014; Enterprise Europe Network, 2019; Laker, 2017).

Initial Issue

Tram tracks represent a serious potential for accidents if tires are caught in the tracks.

Example Not available



Figure 40: Rain sensor in Odense(Odense Municipality, 2018)

Bicycle Escalator

Description

Cyclists can use an escalator to move up a steep hill by stepping of the bicycle on one side as shown in the figure on the right (Valderrama-Meiner, 2019b).

Initial Issue

Steep hills represent a physical obstacle that is difficult to overcome for disadvantaged groups. They – unintendedly – exclude people that have too little physical ability from the entire street network

Example

Trondheim (Norway)

Digital Trip Time Displays

Description

Displays show the live trip duration to selected destinations comparing bicycles with motorized road users. Because bicycles are usually faster on inner city trips, the time advantage can be used to convince non-cyclist to change to the bicycle (Reid, 2018). Additionally, they are a convenient way for cyclists to plan their trip. Displays can also be used to communicate relevant messages on a short notice (City of Copenhagen and Environmental Technical Administration, 2011).

Initial Issue

Communicating the benefit of urban cycling regarding trip durations is difficult (Tranter, 2012). Messages on a short notice cannot be communicated with cyclists

Example Copenhagen (Denmark)

Figure 41: Man using bicycle escalator (Valderrama-Meiner, 2019a)



Figure 42: Digital display with optional messages (City of Copenhagen, 2018)



Cyclists Counter

Description

Cyclist counters count the number of cyclists that pass by them throughout the day and year and shop the current numbers. Besides creating a foundation for data analysis, it can achieve a motivational effect on cyclists and other road users to change mode (Black, 2014; Colville-Andersen, 2018).

Initial Issue

Counting cyclists is essential for data analysis and demand control. Yet, it is usually a time intensive and costly process.



Figure 43: Cyclist counter in San Francisco (Rodriguez, 2015)

Example

Munich (Germany) Oslo (Norway) Copenhagen (Denmark)

Foot & Arm Rests

Description

Foot and arm rests at traffic lights or stop signs do not make cycling safer or faster, yet it improves the level of comfort. Cyclists can hold on to the rests and do not have to get off the bicycle. When traffic signals turn green or intersections free, they can simply are push themselves off and keep some of the potential energy (Colville-Andersen, 2010b; Hoe, 2018).

Initial Issue

takes away the momentum of a cyclist.

Example Copenhagen (Denmark) Montreal (Canada) Berlin (Germany)



Stopping and stepping off at traffic lights Figure 44: Foot and arm rest in Copenhagen (Colville-Andersen, 2010a)

Tilted Bins

Description

Garbage bins are tilted and elevated to make garbage disposal easy for cyclists on the go without the need to stop (Hoe, 2018; Rawsthorn, 2013b).

Initial Issue

Disposing garbage on a bicycle in regular garbage bins is difficult because of their vertical orientation. Cyclists must come to (almost) a halt to dispose their garbage.

Figure 45: Tilted bins for cyclists (Rawsthorn, 2013a)

Example

Copenhagen (Denmark)

Tools and Pump

Description

Providing multiple repair stations and pumps across the cycling network allows cyclists to do simple maintenance on their bicycles themselves and at any point of time (Black, 2014; Great Britain Department for Transport, 2020).

Initial Issue

Cyclists often do not have the tools to do smaller maintenance works on their bicycle at home, work or on the go.

Example Munich (Germany) Dublin (Ireland) Utrecht (Netherlands)



Figure 46: Free bike tools at University College Dublin (Kearns, 2018)

List of Tables

Table 1: Overview of Bicycle Path & Lane elements	11
Table 2: Overview of Intersection Design elements	
Table 3: Overview of Bicycle Storage elements	
Table 4: Overview of Urban Design elements	

List of Figures

Figure 1: Methodology flow chart	8
Figure 2: Overview of infrastructural elements	
Figure 3: Woman cycling on a wide bicycle highway (Evenäs, 2019)	31
Figure 4: Group of people cycling on a highlighted bicycle street (Pinder, 2020)	
Figure 5: Rebuilt cobblestone street with an even bicycle strip (Colville-Andersen 2014)	
Figure 6: Woman on heated bicycle path in Wageningen Schiffer 2015)	
Figure 7: Buffer space protects cyclists from dooring (Schimek, 2018)	
Figure 8: Cyclists on PV bicycle path in Noord-Holland (Furtula 2021)	
Figure 9: Small bollard design in Groningen (Hembrow, 2013)	
Figure 10: Green bollard design in Vancouver (Engel 2019)	
Figure 11: Self-illuminating bicycle path and walkway in Lidzbark Warminski (Strabag, 2016)	35
Figure 12: Entrance to one-way road	
Figure 13: Red-dyed asphalt for bicycle lane (Asphalt Industry Alliance, n.a.)	
Figure 14: Bicycle pictogram on a protective bicycle lane (Herbst, 2020)	
Figure 15: Rendering of a Dutch Intersection (Wagenbuur, 2011)	
Figure 16: Two-stage opposed turn with painted waiting box (National Association of City	
Transportation Officials, 2014)	37
Figure 17: Filled advanced stop lines (Cycling Embassy of Great Britain, n.aa)	
Figure 18: "Dutch style" roundabout in Cambridge (Campaign, 2020)	
Figure 19: Turn on red sign in Belgium (@Qr189 via Wikimedia Commons, 2013)	
Figure 20: Traffic lights at superhighway in Copenhagen (Marianne Weinreich, 2019)	
Figure 21: Green light for cyclists while cars have to wait (Andersen, 2019)	
Figure 22: LED lights embedded in asphalt (City of Copenhagen, 2011)	
Figure 23: Traffic light countdown for cyclists (Colville-Andersen, 2013)	
Figure 24: Modal filter, location unknown (Cycling Embassy of Great Britain, n.ac)	
Figure 25: Inverted-U with a frame lock chain (Seppäla, 2017)	
Figure 26: PIN-code accessible locker for 20 bicycles (Kienzler Stadtmobiliar GmbH, n.a.)	
Figure 27: Entrance to automated underground bicycle parking (Asano, 2017)	
Figure 28: Utrecht parking garage (Yanan, n.a.)	
Figure 29: Explanation of the rights at a flexible parking zone (Maus, 2013)	
Figure 30: Before Oslo removed car parking spots (Clarence, 2017b)	
Figure 31: After Oslo removed car parking spots (Clarence, 2017a)	
Figure 32: Cargo bike parking in Strasbourg (Eurometropole of Strasbourg, 2020)	
Figure 33: Bicycle storage on a French train (Baxter, 2021)	
Figure 34: Monthly car-free Sunday on the Champs Elysees in Paris (Meunier, 2015)	
Figure 35: Tempo 30 zone in Paris with note about cyclists (European Transport Safety Council,	
2021)	
Figure 36: Floating bus stop in Stratford, London (Cycling Embassy of Great Britain, 2020)	
Figure 37: Simple wayfinding in Hertogenbosch (Wagenbuur, 2013)	
Figure 38: Cyclist on cleared bicycle path in winter (Tulenheimo, 2021)	
Figure 39: Rain sensor in Odense(Odense Municipality, 2018)	
Figure 40: Man using bicycle escalator (Valderrama-Meiner, 2019a)	
Figure 41: Digital display with optional messages (City of Copenhagen, 2018)	
Figure 42: Cyclist counter in San Francisco (Rodriguez, 2015)	
Figure 43: Foot and arm rest in Copenhagen (Colville-Andersen, 2010a)	
Figure 44: Tilted bins for cyclists (Rawsthorn, 2013a)	
Figure 45: Free bike tools at University College Dublin (Kearns, 2018)	
i iguie 45. i iee bike tobis at Oniversity Conege Dublin (Keanis, 2010)	